## St. Lucie River Estuary Water Quality Report

This information is provided by the Florida Oceanographic Society with support of the Marine Resources Council. It is collected by the Citizen Volunteer Water Quality Monitoring Network. For historical data go to our website at: http://www.floridaocean.org


For sample results related to bacteria levels go to:

http://martin.floridahealth.gov/programs-and-services/ and click on the Environmental Health link


Posted: 05/03/18

Overall Grade: 83% B GOOD

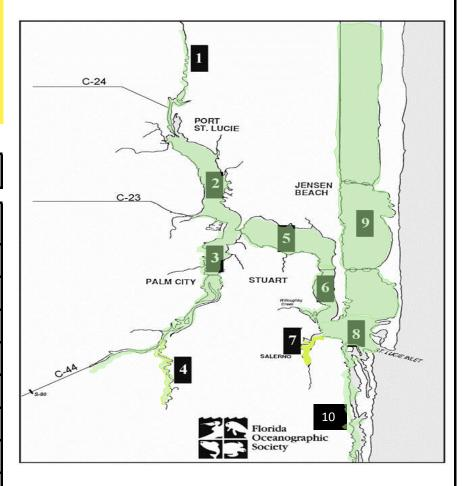
Zone/	Water	рΗ	Visibility	Salinity	Dissolved	Location
Location	Temp. Deg. F		(Secchi) Meters	ppt	Oxygen mg/L	Score Grade
1. Winding North Fork	79	7.8	<b>0.7</b> Fair	<b>5</b> Good	<b>5.6</b> Good	87% B Good
2. North Fork	80	8.1	<b>0.9</b> Fair	<b>23</b> Good	<b>6.7</b> Good	87% B Good
3. South Fork	78	7.9	<b>0.7</b> Fair	<b>23</b> Good	<b>5.5</b> Good	87% B Good
4. Winding South Fork	81	8.0	<b>0.6</b> Fair	<b>9</b> Fair	<b>7.1</b> Good	76% C Satisfactory
5. Wide Middle River	77	8.2	<b>0.7</b> Fair	<b>29</b> Good	<b>6.2</b> Good	87% B Good
6. Narrow Middle River	77	8.3	<b>0.8</b> Fair	<b>35</b> Good	<b>6.0</b> Good	87% B Good
7. Manatee Pocket	77	8.0	<b>0.8</b> Fair	<b>23</b> Fair	<b>4.4</b> Fair	71% C Satisfactory
8. Inlet Area	79	8.1	<b>0.8</b> Fair	<b>33</b> Good	<b>6.1</b> Good	87% B Good
9. Indian River Lagoon	77	8.2	<b>0.6</b> Fair	<b>36</b> Good	<b>5.7</b> Good	87% B Good
10. Intracoastal Waterway South	79	7.5	<b>0.8</b> Fair	<b>35</b> Good	<b>4.6</b> Fair	81% B Good







Comment: The data above may indicate areas of concern in the St. Lucie Estuary. Citizens should call the Florida Department of Environmental Protection (DEP) at 871-7662 or the South Florida Water Management District (SFWMD) 223-2600 to ask about the quality of a specific area and report observations of pollution.



Overall Grading								
Α	В	С	D	F				
100-90	89-80	79-70	69-60	69-0				
IDEAL	GOOD	SATISFACTORY	POOR	DESTRUCTIVE				

Salinity (ppt) Grading							
Zones	description	GOOD	FAIR	POOR			
1&4	upper north & south forks	2-8	1-2 or 8 - 15	<1 or > 15			
2 & 3	lower north & south forks	15 - 25	10 - 15 or > 25	< 10			
5	wide middle river	> 20	15 - 20	< 15			
6	narrow middle river	> 25	20 - 25	< 20			
7	Manatee Pocket	> 27.5	20 - 27.5	< 20			
8	inlet	> 30	25 - 30	< 25			
6	IRL & Intracoastal W'wy	> 30	25 - 30	< 25			